COVERNMENT Search	Health ्
D PUBLIC	
PROFESSIONALS	
HEALTHY LIVING	
ABOUT	
MEDIA	
PUBLICATIONS	
CAREERS	
MINISTERS	

Home > Infectious diseases Latest updates on COVID-19 (Coronavirus)	Diseases
A-Z of infectious diseases	
Fact sheets	
Control guidelines	

Latest updates on COVID-19 (Coronavirus)

On this page

Latest statistics	
Latest press conference	
New cases	
Age and sex breakdown of confirmed cases reported	
<u>in NSW</u>	
Likely source of infection of confirmed cases	
reported in NSW	
Confirmed cases by local health district (LHD)	
Locally acquired cases and clusters in NSW	
Airport screening	
Public Health Orders	
More information	

Latest statistics

As of 8pm 24 March 2020:

Cases	Count
Confirmed cases (incl. interstate residents in	1,029
NSW health care facilities)	
Cases tested and excluded	67,148
Total	68,177

• New cases reported since 8pm 23 March: 211

• Total deaths reported: 7

Latest press conference

COVID-19 Update - Wednesday 25 March

New cases

There have been an additional 211 cases reported in NSW in the past 24 hours.

Age and sex breakdown of confirmed cases reported in NSW

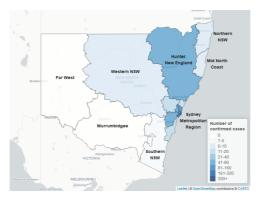
Age group	Female	Male	Total
0-9	1	1	2
10-19	18	11	29
20-29	109	81	190
30-39	89	87	176
40-49	63	88	151
50-59	88	87	175
60-69	80	85	165
70-79	40	53	93
80-89	14	23	37
90-100	7	4	11

Likely source of infection of confirmed cases reported in NSW

Source	Count
Overseas acquired	500
Locally acquired - contact of a confirmed case	176
and/or in a known cluster	
Locally acquired - contact not identified	74
Under investigation	279
Total	818

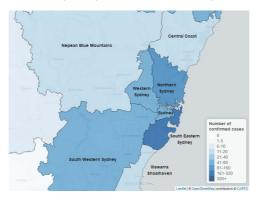
Confirmed cases by local health district (LHD)

Across NSW



This map shows confirmed COVID-19 cases only (based on location of usual residence). Cases without a NSW residential address are not shown. The case definition of a confirmed case is a person who tests positive to a validated specific SARS-CoV-2 nucleic acid test or has the virus identified by electron microscopy or viral culture, at a reference laboratory.

Across Sydney Metropolitan region

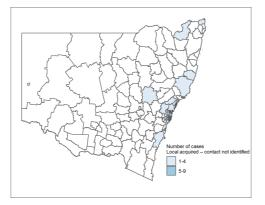


This map shows confirmed COVID-19 cases only (based on location of usual residence). Cases without a NSW residential address are not shown. The case definition of a confirmed case is a person who tests positive to a validated specific SARS-CoV-2 nucleic acid test or has the virus identified by electron microscopy or viral culture, at a reference laboratory.

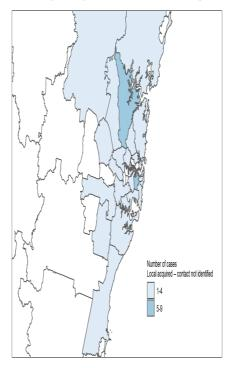
Locally acquired cases and clusters in NSW

Cases without NSW postcode are not shown. LGA 2019 boundaries.

Across NSW







Locally acquired COVID-19 cases in NSW with an unknown source of infection, 24 March 2020

Local Government Area	Cases locally acquired –	
	contact not identified	
Hornsby (A)	5-9	
Sydney (C)	5-9	
Bayside (A)	1-4	
Blacktown (C)	1-4	
Campbelltown (C) (NSW)	1-4	
Canterbury-Bankstown	1-4	
(A)		
Central Coast (C) (NSW)	1-4	
Cessnock (C)	1-4	
Cumberland (A)	1-4	
Georges River (A)	1-4	
Hawkesbury (C)	1-4	
Hunters Hill (A)	1-4	
1		

Inner West (A)	1-4
Ku-ring-gai (A)	1-4
Lake Macquarie (C)	1-4
Liverpool (C)	1-4
Mid-Coast (A)	1-4
Mid-Western Regional (A)	1-4
Mosman (A)	1-4
Newcastle (C)	1-4
Northern Beaches (A)	1-4
Orange (C)	1-4
Parramatta (C)	1-4
Port Macquarie-Hastings	1-4
(A)	
(A) Randwick (C)	1-4
()	1-4
Randwick (C)	
Randwick (C) Ryde (C)	1-4
Randwick (C) Ryde (C) Shoalhaven (C)	1-4 1-4
Randwick (C) Ryde (C) Shoalhaven (C) Sutherland Shire (A)	1-4 1-4 1-4
Randwick (C) Ryde (C) Shoalhaven (C) Sutherland Shire (A) Tenterfield (A)	1-4 1-4 1-4 1-4
Randwick (C) Ryde (C) Shoalhaven (C) Sutherland Shire (A) Tenterfield (A) The Hills Shire (A)	1-4 1-4 1-4 1-4 1-4
Randwick (C) Ryde (C) Shoalhaven (C) Sutherland Shire (A) Tenterfield (A) The Hills Shire (A) Tweed (A)	1-4 1-4 1-4 1-4 1-4 1-4
Randwick (C) Ryde (C) Shoalhaven (C) Sutherland Shire (A) Tenterfield (A) The Hills Shire (A) Tweed (A) Waverley (A)	1-4 1-4 1-4 1-4 1-4 1-4 1-4
Randwick (C) Ryde (C) Shoalhaven (C) Sutherland Shire (A) Tenterfield (A) The Hills Shire (A) Tweed (A) Waverley (A) Willoughby (C)	1-4 1-4 1-4 1-4 1-4 1-4 1-4 1-4

Clusters

ID	Date of first onset	LGA of event	Last case within 14 days	Cases 	Local transmiss
1	16 March 2020	Cessnock	Yes	2	Yes
2	15 March 2020	Camperdown	Yes	2	Yes
3	9 March 2020	Wollongong	Yes	34	Yes
4	8 March 2020	Ryde	Yes	15	Yes
5	17 March 2020	Waverley	Yes	19	Yes
6	17 March 2020	Waverley	Yes	16	Yes
7	24 February 2020	Ryde	Yes	19	Yes
8	8 March 2020	Hornsby	Yes	2	Yes

* Number of associated cases as at 12pm 25 March 2020, resident in NSW.

Airport corooping

Airport screening



Since 2 February 2020, NSW Health been assisting the Australian Government in assessing passengers who arrive at Sydney International Airport from countries with high levels

of COVID-19 community transmission. On 23 March 2020, a total of 1,259 passenger arrivals were screened for possible symptoms of COVID-19. 25 people were transferred to hospital for further evaluation and COVID-19 testing where clinically indicated.

Public Health Orders

- 23 March 2020 Public Health (COVID-19 Places of Social Gathering) Order 2020 under the Public Health Act 2010
- 21 March 2020 <u>Public Health (COVID-19</u> <u>Gatherings) Order 2020 under the Public Health Act</u> 2010
- 20 March 2020 <u>Public Health (COVID-19 Lord</u> <u>Howe Island) Order 2020 under the Public Health</u> <u>Act 2010</u>

More information

NSW Health

- Press conference 23 March
- <u>View all COVID-19 (Coronavirus) press conferences</u>
- <u>View all media releases</u>

Commonwealth

- <u>Australian Health Protection Principal Committee</u> (AHPPC) coronavirus (COVID-19) statement -22 March 2020 2
- <u>Australian Government Department of Health -</u> <u>Coronavirus (COVID-19) health alert</u>
- Australian Government Department of Health -Coronavirus (COVID-19): National Health Plan resources [7]

Page Updated: Wednesday 25 March 2020 Contact page owner: <u>Health Protection NSW</u>

